Contents lists available at ScienceDirect



Journal of Archaeological Science: Reports

journal homepage: www.elsevier.com/locate/jasrep



Provenance analysis of obsidian artifacts from the Indigirka River basin (Northeast Siberia) and the long-distance exchange of raw material in prehistoric Siberian Arctic



Yaroslav V. Kuzmin^{a,b,*}, Viktor M. Dyakonov^c, Michael D. Glascock^d, Andrei V. Grebennikov^{e,f}

^a Sobolev Institute of Geology and Mineralogy, Siberian Branch of the Russian Academy of Sciences, Koptyug Avenue 3, Novosibirsk 630090, Russian Federation

^b Laboratory of Mesozoic and Cenozoic Continental Ecosystems, Tomsk State University, Lenin Avenue 36, Tomsk 634050, Russian Federation

^c Institute of Studies the Humanities and Problems of Indigenous People of the North, Siberian Branch of the Russian Academy of Sciences, Petrovsky Street 1, Yakutsk

677027, Russian Federation

^d Research Reactor Center, University of Missouri, 1513 Research Park Drive, Columbia, MO 65211, United States

e Far Eastern Geological Institute, Far Eastern Branch of the Russian Academy of Sciences, 100-Letiya Vladivostoku Avenue 159, Vladivostok 690022, Russian Federation

^f Far Eastern Federal University, Sukhanov Street 8, Vladivostok 690950, Russian Federation

ARTICLEINFO	A B S T R A C T
Keywords: Obsidian Provenance study XRF analysis Indigirka River Northeast Siberia Long-distance exchange	For the first time, an obsidian provenance study is performed for artifacts from the Indigirka River basin (Northeast Siberia). The non-destructive ED–XRF analysis of seven obsidian items from the Buolumuna-Taasa site, dated to the Neolithic (ca. 5000–1000 cal BC), shows that all of them originated from the Lake Krasnoe source, situated ca. 1300 km away. This is a remarkable example of super-long-distance transport / exchange of obsidian in prehistory of Siberian Arctic, and it testifies in favor of extensive contacts of ancient population in Northeast Siberia since the Mesolithic, ca. 6900 cal BC, or even earlier.

1. Introduction

Investigations of the primary sources for archaeological obsidian began in the 1960s in the Mediterranean region (Cann and Renfrew, 1964), and quickly spread to other parts of the globe (see, for example: Glascock, 2002; Summerhayes, 2009; Ambrose, 2012). It resulted in understanding not only the patterns of lithic resource exploitation but also the peculiarities of human movements and contacts in antiquity. The importance of this kind of research was emphasized by Williams-Thorpe (1995) who noticed that traditional archaeological approach was unable to reconstruct the contact zones and exchange networks which existed in prehistory.

Obsidian provenance studies in eastern Russia were initiated quite late, only in the early 1990s (e.g. Shackley et al., 1996; Kuzmin et al., 2002a, Kuzmin et al., 2002b), and resulted in the establishment of the main patterns of raw material acquisition and exchange in prehistory for the southern Russian Far East (including Maritime and Amur provinces, Sakhalin Island, and Kurile Islands) and neighboring regions of Northeast Asia (Hokkaido Island of Japan, Korean Peninsula, and Northeast China) (e.g. Kuzmin, 2010, 2014, 2017). It was shown that obsidian was an important commodity traded / exchanged since the Upper Paleolithic (ca. 28,000 years ago) over long distances, often exceed 600–700 km in a straight line.

Obsidian is also known at prehistoric sites further north—in Northeast Siberia (see Shahgedanova et al., 2002; Suslov, 1961)—covers basins of the Kolyma, Indigirka, and Yana rivers, coastal lowlands of the Arctic Ocean, the insular High Arctic, Koryak Uplands, and Chukotka region (Fig. 1). Here obsidian provenance studies began only in 2009, and the first results were recently released (Grebennikov et al., 2018; Kuzmin, 2019a; Kuzmin et al., 2018; Pitulko et al., 2019). The largest concentration of obsidian artifacts is detected in the Chukotka region (see Dikov, 1997; Kiryak, 2010); towards the west of it, in the basins of Kolyma and Indigirka rivers, obsidian is quite rare. Until recently, the investigations of obsidian provenance were done only in the Kolyma River basin (Kuzmin et al., 2018). In this paper, we report the results of analysis for obsidian artifacts from the westernmost occurrence in mainland Siberia – in the Indigirka River basin, and discuss its impact on understanding the patterns of prehistoric raw material

https://doi.org/10.1016/j.jasrep.2020.102226

^{*} Corresponding author at: Sobolev Institute of Geology and Mineralogy, Siberian Branch of the Russian Academy of Sciences, Koptyug Avenue 3, Novosibirsk 630090, Russian Federation.

E-mail addresses: kuzmin@fulbrightmail.org, kuzmin_yv@igm.nsc.ru (Y.V. Kuzmin), arkh_muz@mail.ru (V.M. Dyakonov), glascockm@missouri.edu (M.D. Glascock), greandr@mail.ru (A.V. Grebennikov).

Received 5 November 2019; Received in revised form 15 January 2020; Accepted 19 January 2020 2352-409X/ © 2020 Elsevier Ltd. All rights reserved.

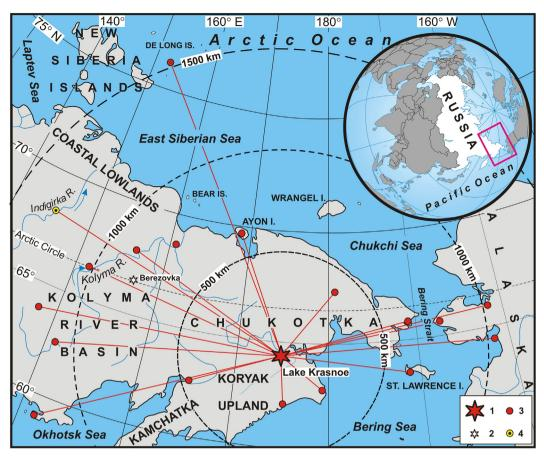


Fig. 1. Archaeological sites in Northeast Siberia and Alaska and obsidian sources in Northeast Siberia under consideration. 1 – the Lake Krasnoe obsidian source; 2 – possible obsidian source in the Berezovka River basin; 3 – the most remote archaeological sites in Northeast Siberia with obsidian from the Lake Krasnoe source; 4 – Boulumuna-Taasa site.

exchange and transportation in Northeast Siberia.

2. Material and methods

Obsidian is very rare in prehistoric complexes west of the Kolyma River, and only a handful of sites in the Indigirka River basin contain artifacts made of this raw material. It was initially discovered by Everstov (1979; see also Fedoseeva, 1980, p. 150) at the Belaya Gora site in the middle course of the Indigirka River. Unfortunately, obsidian from this site is not currently available for analysis.

One of the few localities from where we were able to obtain obsidian is the Buolumuna-Taasa site. It is situated in middle part of the Indigirka River basin, 11.5 km SW of the Belaya Gora town, on the terrace of the Indigirka River 10–15 m above the water level; geographic coordinates are 68° 28′ 08″ N, 145° 58′ 51″ E (Fig. 1). The site was discovered in 1980 (Everstov, 1981), and test excavations (12 m²) were conducted in 1980 and 2002. As a result, lithic artifacts, pottery, and some burnt animal bones were unearthed. Among the stone artifacts, there were fragmented knife, polished tool, four points, and seven knife-like blades; three arrowheads; four end scrapers; three complete knives; four insets; grinding stones; and four cores. Pottery was represented by fragments with net and cord design, and it became clear that items of two cultural complexes, Syalakh and Belkachi (see Alekseyev and Dyakonov, 2009), are mixed in the cultural layer.

The latest small-scale excavations (4 m²) at the Buolumuna-Taasa site were conducted in 2016–2017 by V.M. Dyakonov. Seventy five lithics, 37 potsherds (with waffle, cord, and smooth designs), and four animal bones were found, including seven black obsidian items (Fig. 2). Stone artifacts are represented by following categories: flakes (n = 40),




Fig. 2. Obsidian artifacts from the Boulumuna-Taasa site analyzed by ED-XRF.

two made of obsidian; blades (n = 31), two made of obsidian; insets on blade (n = 2) and a burin-like tool, all made of obsidian; and a scraper. The most common lithic raw materials at the Buolumuna-Taasa site are flint, silicified schist and chalcedony.

According to typology of stone artifacts and pottery, the Buolumuna-Taasa site belongs to the Neolithic epoch. Remains of all three major archaeological complexes of the Arctic Neolithic—Syalakh, Belkachi, and Ymyyakhtakh—were found. Unfortunately, due to mixture of artifacts of different complexes, it was impossible to sub-divide the cultural layer into separate stratigraphic units, and we treat the site as a palimpsest. Based on general cultural chronology of northern Yakutia (Alekseyev and Dyakonov, 2009; Pitulko and Pavlova, 2016; Kuzmin et al., 2018), the age of site can be established within the fifth second millennia BC (ca. 5000-1000 cal BC; or ca. 6500-3000 BP).

Due to extreme rarity of obsidian in Northeast Siberia west of the Kolyma River (Kuzmin et al., 2018; Pitulko et al., 2019), we decided to analyze all seven obsidian artifacts from the Buolumuna-Taasa site by non-destructive geochemical method, in order to establish their provenance. The Energy Dispersive X-ray Fluorescence (ED-XRF) analysis was performed at the Archaeometry Laboratory, Research Reactor Center, University of Missouri (MURR) at Columbia, MO, USA, A few of the artifacts were below the traditional size and thickness recommended for ED-XRF but none were so small that they could not be analyzed reasonably.

Measurements were performed using a ThermoScientific ARL Quantx ED-XRF spectrometer. The instrument has a rhodium-based Xray tube and thermoelectrically-cooled silicon-drift detector (SDD). The tube was operated at 35 kV and current was automatically adjusted to a fixed 30% dead time. The samples were counted for two minutes each permitting measurements for the following elements: Mn, Fe, Zn, Rb, Sr, Y, Zr, Nb, and Th. Normalization to the Compton scattering peak was used to account for differences in sample size and thickness. The Quantx ED-XRF spectrometer was calibrated for obsidian by measuring a set of 40 very well-characterized obsidian source samples previously analyzed by Neutron Activation Analysis (NAA), Inductively Coupled Plasma - Mass Spectrometry (ICP-MS), and XRF methods.

In order to find the most probable match to the primary locale(s) of obsidian, the geochemical data on the sources from Chukotka and Kamchatka regions previously studied by our group were used for comparison (Grebennikov and Kuzmin, 2017; Grebennikov et al., 2010, 2014, 2018). We employed the approach developed by Glascock et al. (1998), described in detail in our previous publications (e.g. Kuzmin and Glascock, 2007, 2014; Kuzmin et al., 2002a, 2002b, 2013). Briefly, the procedure is the following. All specimens from primary sources were previously tested by NAA at the MURR, and a comprehensive geochemical "signatures", based on the composition of 28 elements, were established (e.g. Grebennikov and Kuzmin, 2017; Grebennikov et al., 2018). Afterwards, it was possible to use the smaller number of elements measured by XRF to identify the obsidian source. Statistical grouping, based on bivariate plots, and cluster and discriminant classification analyses, was performed by using the GAUSS software (available from the MURR on request), to indicate the obsidian sources with greater than 90% probability.

3. Results and discussion

The element contents and ratios for analyzed artifacts are presented in Table 1. Due to the normalization procedure used to estimate the amount of sample exposed to X-rays, many of the absolute concentrations for small/thin samples have incorrect absolute values. To reduce this problem, the concentration data for the most useful elements (Rb and Y) were converted to ratios by dividing by the concentration of Zr (Fig. 3, B).

The process of assigning sources actually involves eliminating the

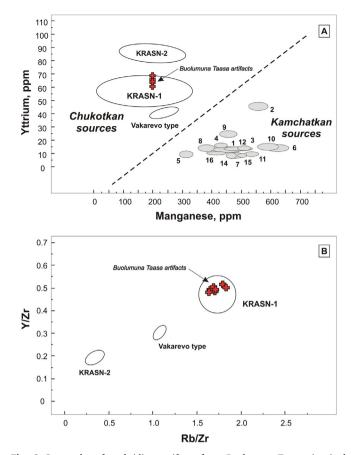


Fig. 3. Scatterplots for obsidian artifacts from Boulumuna-Taasa site (red crosses) compared to obsidian sources in Chukotka and Kamchatka (source ellipses are shown at the 90% confidence interval): A - Mn vs. Y (Kamchatkan sources Nos. 1-16 are KAM-1 through KAM-16; see Grebennikov & Kuzmin, 2017); B - Rb/Zr vs. Y/Zr ratios for Chukotkan sources.

locales that clearly do not match the artifacts and then selecting the best matching source from the remainder. Scatterplots (Fig. 3) illustrate how the artifacts in this investigation were assigned to particular source. The regional sources considered were Cape Medvezhiy (KRASN-1) and Cape Ribachiy (KRASN-2), both in the Lake Krasnoe of Chukotka region (Grebennikov et al., 2018). The results show that all of artifacts from Boulumuna-Taasa came from the locality known as Cape Medvezhiy (KRASN-1). None of other possible sources-on Kamchatka Peninsula (KAM-1 - KAM-16) (see Grebennikov and Kuzmin, 2017) and the Vakarevo on Chukotka (with unknown precise position; see Grebennikov et al., 2018)-fit the geochemical composition of the Boulumuna-Taasa artifacts (Fig. 3, A-B).

In the 1930s, some information on the presence of primary locality with obsidian in the Kolyma River basin was published by Wakar (1934). He described obsidian in the basin of Berezovka River, tributary of the Kolyma River (see Fig. 1). According to his information, obsidian

Table 1

Sample ID^{\dagger}	Mn	Fe	Zn	Rb	Sr	Y	Zr	Nb	Th	Rb/Zr	Y/Zr
KU1304	199.7	7128.9	54.3	230.4	3.0	64.9	134.8	8.5	21.8	1.71	0.48
KU1305	199.7	6471.5	46.6	214.0	2.5	63.5	129.4	8.7	20.6	1.65	0.49
KU1306	199.7	7897.8	59.1	239.0	2.7	68.4	132.8	8.4	21.7	1.80	0.52
KU1307	199.7	6742.2	48.0	221.8	2.2	65.7	130.9	9.0	19.9	1.69	0.50
KU1308	199.7	8811.7	67.8	250.8	2.9	68.7	137.0	9.1	23.2	1.83	0.50
KU1309	199.7	6173.5	41.9	205.4	2.4	60.3	125.3	8.9	17.7	1.64	0.48
KU1310	199.7	7268.0	51.1	223.0	3.3	64.1	130.1	7.4	19.0	1.71	0.49

Correspond to those in the MURR database.

constitutes part of liparite (rhyolite) dike. However, it is not clear what kind of rock was found: pure obsidian suitable for making tools or perlite with non-homogenous texture. According to microscopic examination (Wakar, 1934, pp. 5-7), green volcanic glass has inclusions of crystals up to 1 mm in diameter; this is more typical for perlite rather than for obsidian. The water content in volcanic glass is 1.40-7.16 wt%, again more common in perlites than in obsidians. Perlite-like volcanic glasses with relatively high content of water (up to 6.0 wt%) are found in several places in Northeast Siberia (Nasedkin, 1983) but because of its low quality-brittle texture without sharp conhoidal fracture-it was never used by prehistoric people. Numerous dikes of perlite are described in the Northeast Siberia by Nasedkin (1983) but none of them contain waterless volcanic glass. Also, the small size of liparite dikes with "obsidian" (only 4-5 m long, and 1.5-2 m wide) and possible inaccessibility to them by ancient people because these rocks were not exposed in prehistory and no obsidian pebbles could be found in the river channel, resulted in absence of this volcanic glass in prehistoric lithic assemblages.

The important part of our conclusion about the Lake Krasnoe source as main supplier of obsidian for entire Northeast Siberia is that all the analyses used in this and related studies (see Kuzmin et al., 2008, 2018; Grebennikov and Kuzmin, 2017; Grebennikov et al., 2010, 2014, 2018; Pitulko et al., 2019) were performed at the same laboratory (MURR), with the same analytical standards and reference samples. This issue became now crucial when data produced by different laboratories are not compatible due to several reasons (see Suda et al., 2018). This is especially true in cases of application of semi-quantitative ED–XRF analysis, which on the one hand is non-destructive but on the other hand can generate unreliable data. Therefore, the cross-analysis of obsidian samples by different methods is now recommended (e.g. Orange et al., 2017; Kasztovszky et al., 2018). In our case, use of both NAA and XRF methods give us confidence that our results are reliable.

The distance between the primary obsidian source on the Lake Krasnoe and the Boulumuna-Taasa site is 1330 km as crow flies (Fig. 1). This is a case of one of the longest transportation of obsidian in mainland Northeast Asia in general (Kuzmin, 2017, pp. 6–7), and in Northeast Siberia in particular. Only the Zhokhov site in the Siberian High Arctic has record of longer transport of raw material, ca. 1500 km in straight line and ca. 2000 km considering the coastline at ca. 8900–8600 cal BP (Pitulko et al., 2019).

The Zhokhov site is located on the small island of the same name, part of the De Long archipelago east of the larger New Siberia Islands (Fig. 1). Obsidian was brought here from Chukotka region as semiready forms (cores and blades) (Pitulko et al., 2019). The same pattern is observed for sites in the Kolyma River basin, at the distance from the source of ca. 800–1100 km in a straight line (Fig. 1). It seems logical that people transported ready tools or cores over great distances, well beyond the "supply zone" of ca. 300 km (e.g. Renfrew 1975). When such distance reach ca. 1000 km as the crow flies, it may be called "super-long-distance" exchange of obsidian (Kuzmin, 2019b; Pitulko et al., 2019).

The results of this study along with other data available for Northeast Siberia and Alaska show that the Lake Krasnoe source was the most important supplier of high quality raw material in this part of the world (Fig. 1). As for Alaska, obsidian from the Lake Krasnoe source was identified at several localities: Hillside site, St. Lawrence Island, and Aqulaak 3–3 site near Cape Prince of Wales (Cook, 1995, p. 98); Deering site, Seward Peninsula (Reuther, 2009); and Iyatayet site, Norton Sound (Tremayne, 2015; Tremayne et al., 2018) (Fig. 1).

Besides Alaska (see Rasic, 2016), this obsidian is identified on Chukotka, Koryak Upland, basins of Kolyma and Indigirka rivers, Zhokhov Island, and the northern coast of Okhotsk Sea. The rough estimate of the size of interaction sphere in prehistory of Siberian Arctic is several million square kilometers (Pitulko et al., 2019).

This is a significant conclusion about the scale of human contacts and migrations in Siberian Arctic and beyond it (Alaska) in antiquity, which was unknown before (Dikov 1997, 2003, 2004; Kiryak, 2010). The earliest solid data known today about the obsidian exchange in Northeast Siberia demonstrate that it was moved from the primary source to faraway utilization site at ca. 6900 cal BC (Zhokhov Island). However, considering the presence of obsidian artifacts at the Orlovka II site in western Chukotka associated with the Upper Paleolithic (Kiryak, 2010), we can suggest that obsidian acquisition and exchange in Northeast Siberia began before the Mesolithic. It is additionally testified by the Ushki cluster on the neighboring Kamchatka region where the earliest cultural complex with obsidian is dated to late Upper Paleolithic, ca. 15,400 cal BC (Kuzmin et al., 2008).

Based on our knowledge, none of ca. 120 obsidian artifacts from the Kolyma River basin, Zhokhov and Boulumuna-Taasa sites, analyzed by our team (see Kuzmin et al., 2018; Pitulko et al., 2019), belong to any other source rather than the Lake Krasnoe. Obsidian from another region in eastern Russia with numerous primary sources—Kamchat-ka—never reached the territory beyond the Koryak Upland and (possibly) the easternmost Chukotka (Grebennikov et al., 2018).

4. Conclusions

Obsidian at the Buolumuna-Taasa site in the Indigirka River basin was brought from the Lake Krasnoe area in Chukotka. This primary source was the main supplier of high quality volcanic glass in entire Northeast Siberia in the Mesolithic – Neolithic, and possibly in the late Upper Paleolithic. The distances from source to utilization sites vary from a few kilometers to hundreds of kilometers, often exceeding 1000 km in a straight line. The sphere of interaction and contacts in Siberian Arctic in the Mesolithic – Neolithic cover enormously large territory, with estimate of its size as ca. 4,000,000 km². Obsidian was brought to prehistoric sites in Siberian Arctic mainly as ready tools or cores, in order to maximize the effectiveness of transportation efforts. Only by using the obsidian provenance studies it is possible to reconstruct the prehistoric exchange networks and contacts in Northeast Siberia.

CRediT authorship contribution statement

Yaroslav V. Kuzmin: Conceptualization, Investigation. Viktor M. Dyakonov: Data curation, Investigation. Michael D. Glascock: Investigation. Andrei V. Grebennikov: Investigation

Acknowledgments

I am grateful to Dr. Jeffrey T. Rasic for useful comments on the earlier version of this paper. The Archaeometry Laboratory at MURR was supported in part by a grant from the U.S. National Science Foundation (NSF-1912776). The research by Y.V. Kuzmin and A.V. Grebennikov were supported by the State Assignment of the Sobolev Institute of Geology and Mineralogy, Siberian Branch of the Russian Academy of Sciences, with funding provided by the Ministry of Science and Higher Education of the Russian Federation.

References

- Alekseyev, A.N., Dyakonov, V.M., 2009. Radiocarbon chronology of Neolithic and Bronze Age cultures in Yakutia. Archaeol. Ethnol. Anthropol. Eurasia 37 (3), 26–40.
- Ambrose, S.H., 2012. Obsidian dating and source exploitation studies in Africa. In: Liritzis, I., Stevenson, C.M. (Eds.), Obsidian and Ancient Manufactured Glasses.
- University of New Mexico Press, Albuquerque, pp. 56–72.
- Cann, J.R., Renfrew, C., 1964. The characterization of obsidian and its application to the Mediterranean region. Proc. Prehist. Soc. 30, 111–133.
- Cook, J.P., 1995. Characterization and distribution of obsidian in Alaska. Arctic Anthropol. 32 (1), 92–100.
- Dikov, N.N., 1997. Asia at the Juncture with America in Antiquity (The Stone Age of the Chukchi Peninsula). Shared Beringian Heritage Program, Anchorage (AK).
- Dikov, N.N., 2003. Archaeological Sites of Kamchatka, Chukotka, and the Upper Kolyma. Shared Beringian Heritage Program, Anchorage (AK).
- Dikov, N.N., 2004. Early Cultures of Northeastern Asia. Shared Beringian Heritage

Y.V. Kuzmin, et al.

Program, Anchorage (AK).

- Everstov, S.I., 1979. Issledovaniya zapolyarnoi Indigirki (The studies of trans-polar Indigirka). In: Rybakov, B.A. (Ed.), Arkheologicheskie Otkrytiya 1978 Goda. Nauka Publishers, Moscow, pp. 285 (in Russian).
- Everstov, S.I., 1981. Raboty Nizhneindigirskogo otryada (The works of the Lower Indigirka team). In: Rybakov, B.A. (Ed.), Arkheologicheskie Otkrytiya 1980 Goda. Nauka Publishers, Moscow, pp. 222–223 (in Russian).
- Fedoseeva, S.A., 1980. Ymyyakhtakhskaya Kultura Severo-Vostochnoi Azii (The Ymyyakhtakh Culture of Northeast Asia). Nauka Publishers, Novosibirsk (in Russian). Glascock, M.D., 2002. Obsidian provenance research in the Americas. Accounts Chem. Res. 35, 611–617.
- Glascock, M.D., Braswell, G.E., Cobean, R.H., 1998. A systematic approach to obsidian source characterization. In: Shackley, M.S. (Ed.), Archaeological Obsidian Studies: Method and Theory. Plenum Press, New York & London, pp. 15–65.
- Grebennikov, A.V., Kuzmin, Y.V., 2017. The identification of archaeological obsidian sources on Kamchatka Peninsula (Russian Far East) using geochemical and geological data: current progress. Quat. Internat. 442B, 95–103.
- Grebennikov, A.V., Kuzmin, Y.V., Glascock, M.D., Popov, V.K., Budnitskiy, S.Y., Dikova, M.A., Nozdrachev, E.A., 2018. The Lake Krasnoe obsidian source in Chukotka (Northeastern Siberia): Geological and geochemical frameworks for provenance studies in Beringia. Archaeol. Anthropol. Sci. 10, 599–614.
- Grebennikov, A.V., Popov, V.K., Glascock, M.D., Speakman, R.J., Kuzmin, Y.V., Ptashinsky, A.V., 2010. Obsidian provenance studies on Kamchatka Peninsula (far eastern Russia): 2003–9 results. In: Kuzmin, Y.V., Glascock, M.D. (Eds.), Crossing the Straits: Prehistoric Obsidian Source Exploitation in the North Pacific Rim. Archaeopress, Oxford, pp. 89–120.
- Grebennikov, A.V., Popov, V.K., Kuzmin, Y.V., 2014. Geochemistry of volcanic glasses and the search strategy for unknown obsidian sources on Kamchatka Peninsula (Russian Far East). In: Ono, A., Glascock, M.D., Kuzmin, Y.V., Suda, Y. (Eds.), Methodological Issues for Characterisation and Provenance Studies of Obsidian in Northeast Asia. Archaeopress, Oxford, pp. 95–108.
- Kasztovszky, Z., Maróti, B., Harsányi, I., Párkányi, D., Szilágyi, V., 2018. A comparative study of PGAA and portable XRF used for non-destructive provenancing archaeological obsidian. Quat. Internat. 468, 179–189.
- Kiryak (Dikova), M.A., 2010. The Stone Age of Chukotka, Northeastern Siberia (New Materials). Archaeopress, Oxford.
- Kuzmin, Y.V., 2010. Crossing mountains, rivers, and straits: A review of the current evidence for prehistoric obsidian exchange in Northeast Asia. In: Kuzmin, Y.V., Glascock, M.D. (Eds.), Crossing the Straits: Prehistoric Obsidian Source Exploitation in the North Pacific Rim. Archaeopress, Oxford, pp. 137–153.
- Kuzmin, Y.V., 2014. Geoarchaeological aspects of obsidian source studies in the southern Russian Far East and brief comparison with neighbouring regions. In: Ono, A., Glascock, M.D., Kuzmin, Y.V., Suda, Y. (Eds.), Methodological Issues for Characterisation and Provenance Studies of Obsidian in Northeast Asia. Archaeopress, Oxford, pp. 143–165.
- Kuzmin, Y.V., 2017. Obsidian as a commodity to investigate human migrations in the Upper Paleolithic, Neolithic, and Paleometal of Northeast Asia. Quat. Internat. 442B, 5–11.
- Kuzmin, Y.V., 2019a. Obsidian provenance studies in the far eastern and northeastern regions of Russia and exchange networks in the prehistory of Northeast Asia: A review. Documenta Praehistorica 46, 296–307.
- Kuzmin, Y.V., 2019b. Super-long-distance exchange of obsidian in the prehistoric Arctic: Current evidence from Northeast Siberia and Alaska. In: International Obsidian Conference, 27–29 May 2019, Sárospatak (Hungary). Program, Abstracts, and Field Guide. Hungarian National Museum, Budapest, p. 40.
- Kuzmin, Y.V., Glascock, M.D., 2007. Two islands in the ocean: prehistoric obsidian exchange between Sakhalin and Hokkaido, Northeast Asia. J. Island Coastal Archaeol. 2, 99–120.
- Kuzmin, Y.V., Glascock, M.D., 2014. The Neutron Activation Analysis of volcanic glasses in the Russian Far East and neighbouring Northeast Asia: A summary of the first 20 years of research. In: Ono, A., Glascock, M.D., Kuzmin, Y.V., Suda, Y. (Eds.), Methodological Issues for Characterisation and Provenance Studies of Obsidian in Northeast Asia. Archaeopress, Oxford, pp. 85–93.

- Kuzmin, Y.V., Alekseyev, A.N., Dyakonov, V.M., Grebennikov, A.V., Glascock, M.D., 2018. Determination of the source for prehistoric obsidian artifacts from the lower reaches of Kolyma River, Northeastern Siberia, Russia, and its wider implications. Quat. Internat. 476, 95–101.
- Kuzmin, Y.V., Glascock, M.D., Izuho, M., 2013. The geochemistry of the major sources of archaeological obsidian on Hokkaido Island (Japan): Shirataki and Oketo. Archaeometry 55, 355–369.
- Kuzmin, Y.V., Glascock, M.D., Sato, H., 2002a. Sources of archaeological obsidian on Sakhalin Island (Russian Far East). J. Archaeol. Sci. 29, 741–749.
- Kuzmin, Y.V., Popov, V.K., Glascock, M.D., Shackley, M.S., 2002b. Sources of archaeological volcanic glass in the Primorye (Maritime) Province, Russian Far East. Archaeometry 44, 505–515.
- Kuzmin, Y.V., Speakman, R.J., Glascock, M.D., Popov, V.K., Grebennikov, A.V., Dikova, M.A., Ptashinsky, A.V., 2008. Obsidian use at the Ushki Lake complex, Kamchatka Peninsula (Northeastern Siberia): Implications for terminal Pleistocene and early Holocene human migrations in Beringia. J. Archaeol. Sci. 35, 2179–2187.
- Nasedkin, V.V., 1983. Kisly Vulkanism i Vodosoderzhashchie Stekla Severo-Vostoka SSSR (The Acidic Volcanism and Hydrated Glasses of Northeastern USSR). Nauka Publishers, Moscow (in Russian).
- Orange, M., Le Bourdonnec, F.-X., Bellot-Gurlet, L., Lugliè, C., Dubernet, S., Bressy-Leandri, C., Scheffers, A., Joannes-Boyau, R., 2017. On sourcing obsidian assemblages from the Mediterranean area: Analytical strategies for their exhaustive geochemical characterization. J. Archaeol. Sci.: Rep. 12, 834–844.
- Pitulko, V.V., Pavlova, E.Y., 2016. Geoarchaeology and Radiocarbon Chronology of Stone Age Northeast Asia. Texas A&M University Press, College Station (TX).
- Pitulko, V.V., Kuzmin, Y.V., Glascock, M.D., Pavlova, E.Y., Grebennikov, A.V., 2019. 'They came from the ends of the earth': Long-distance exchange of obsidian in the High Arctic during the Early Holocene. Antiquity 93, 28–44.
- Rasic, J.T., 2016. Archaeological evidence for transport, trade, and exchange in the north American Arctic. In: Friesen, T.M., Mason, O.K. (Eds.), The Oxford Handbook of the Prehistoric Arctic. Oxford University Press, New York, pp. 131–152.
- Renfrew, C., 1975. Trade as action at a distance: Questions of integration and communication. In: Lamberg-Karlovsky, C. (Ed.), Ancient Civilization and Trade. University of New Mexico Press, Albuquerque (NM), pp. 3–59.
- Reuther, J.D., 2009. Obsidian analysis data. In: Bowers, P.M. (Ed.), The Archaeology of Deering, Alaska: Final Report on the Village Safe Water Archaeological Program. Appendices. Vol 2. Northern Land Use Research. Inc., Fairbanks (AK), pp. E79–E82.
- Shackley, M.S., Glascock, M.D., Kuzmin, Y.V., Tabarev, A.V., 1996. Geochemical characterization of archaeological obsidian from the Russian Far East: a pilot study. Int. Assoc. Obsidian Stud. Bull. 17, 16–19.
- Shahgedanova, M., Perov, V., Mudrov, Y., 2002. The mountains of northern Russia. In: Shahgedanova, M. (Ed.), The Physical Geography of Northern Eurasia. Oxford University Press, New York, pp. 296–313.
- Suda, Y., Grebennikov, A.V., Kuzmin, Y.V., Glascock, M.D., Wada, K., Ferguson, J.R., Kim, J.C., Popov, V.K., Rasskazov, S.V., Yasnygina, T.A., Saito, N., Takehara, H., Carter, T., Kasztovszky, Z., Biró, K.T., Ono, A., 2018. Inter-laboratory validation of the WDXRF, EDXRF, ICP–MS, NAA and PGAA analytical techniques and geochemical characterisation of obsidian sources in northeast Hokkaido Island Japan. J. Archaeol. Sci.: Rep. 17, 379–392.
- Summerhayes, G., 2009. Obsidian network patterns in Melanesia: Sources, characterization and distribution. Bull. Indo-Pacific Prehist. Assoc. 29, 109–124.
- Suslov, S.P., 1961. Physical Geography of Asiatic Russia. W.H. Freeman, San Francisco & London
- Tremayne, A.H., 2015. The Origin and Development of Maritime Foraging System in Northern Alaska. Unpublished Ph.D. dissertation, University of California–Davis.
- Tremayne, A.H., Darwent, C.M., Darwent, J., Eldridge, K.A., Rasic, J.T., 2018. Iyatayet revisited: A report on renewed investigations of a stratified Middle-to-Late Holocene coastal campsite in Norton Sound, Alaska. Arctic Anthropol. 55 (1), 1–23.
- Wakar, W.A., 1934. Gangliparite und -obsidiane aus dem Kolymschen Gebiete. Zeitschr. Kristallogr. Mineral. Petrograp. Abt. B. Mineralog. Petrograph. Mitteil. 45, 1–18.
- Williams-Thorpe, O., 1995. Obsidian in the Mediterranean and Near East: A provenancing success story. Archaeometry 37, 217–248.